EVEREST

Calendar

Images of a bygone era by Toni Hagen

2017




Sherpa woman from Thame.



Sherpa family from the Khangchendzonga area.

Jan	uary														2	2017
SUN	MON	TUE	WED	THU	FRI	SAT	SUN	MON	TUE	WED	THU	FRI	SAT	SUN	MON	TUE
1	2	3	4	5	6	7	8	9	10	11	12	13	14	15	16	17
			18	19	20	21	22	23	24	25	26	27	28	29	30	31




The village of Khumjung (3800 m) with Ama Dablam towering in the background

rebi	ruary														2	,U1 /
WED	THU	FRI	SAT	SUN	MON	TUE	WED	THU	FRI	SAT	SUN	MON	TUE	WED	THU	FRI
1	2	3	4	5	6	7	8	9	10	11	12	13	14	15	16	17
			18	19	20	21	22	23	24	25	26	27	28			



A communal gather at a religious ceremony in the Sherpa heartland.

Mar	ch														2	2017
WED	THU	FRI	SAT	SUN	MON	TUE	WED	THU	FRI	SAT	SUN	MON	TUE	WED	THU	FRI
1	2	3	4	5	6	7	8	9	10	11	12	13	14	15	16	17
			18	19	20	21	22	23	24	25	26	27	28	29	30	31




In the house of Sonam Sherpa at Chaunrikharka. Sonam was the sardar for Toni Hagen during his first expeditions in 1951–1953.

Apri	l														2	2017
SAT	SUN	MON	TUE	WED	THU	FRI	SAT	SUN	MON	TUE	WED	THU	FRI	SAT	SUN	MON
1	2	3	4	5	6	7	8	9	10	11	12	13	14	15	16	17
			18	19	20	21	22	23	24	25	26	27	28	29	30	_



Sherpa woman churning butter in her kitchen using the traditional *dongmo*.

May	7														2	2017
MON	TUE	WED	THU	FRI	SAT	SUN	MON	TUE	WED	THU	FRI	SAT	SUN	MON	TUE	WED
1	2	3	4	5	6	7	8	9	10	11	12	13	14	15	16	17
•			18	19	20	21	22	23	24	25	26	27	28	29	30	31



At work in the fields in the Khangchendzonga region.

June	2														2	2017
THU	FRI	SAT	SUN	MON	TUE	WED	THU	FRI	SAT	SUN	MON	TUE	WED	THU	FRI	SAT
1	2	3	4	5	6	7	8	9	10	11	12	13	14	15	16	17
			18	19	20	21	22	23	24	25	26	27	28	29	30	



Tibetan nomads who come over Nangpa La to stay in the Khumbu during winter shelter in a cave.

July	,														2	2017
SAT	SUN	MON	TUE	WED	THU	FRI	SAT	SUN	MON	TUE	WED	THU	FRI	SAT	SUN	MON
1	2	3	4	5	6	7	8	9	10	11	12	13	14	15	16	17
•			18	19	20	21	22	23	24	25	26	27	28	29	30	31



The interior of Beding monastery in Rolwaling.

Aug	ust														2	O17
TUE	WED	THU	FRI	SAT	SUN	MON	TUE	WED	THU	FRI	SAT	SUN	MON	TUE	WED	THU
1	2	3	4	5	6	7	8	9	10	11	12	13	14	15	16	17
			18	19	20	21	22	23	24	25	26	27	28	29	30	31



Tucked to the right is the Tengboche Monastery as it looked like before being destroyed by a fire in 1989.

Sep	tembe	er													2	2017
FRI	SAT	SUN	MON	TUE	WED	THU	FRI	SAT	SUN	MON	TUE	WED	THU	FRI	SAT	SUN
1	2	3	4	5	6	7	8	9	10	11	12	13	14	15	16	17
			18	19	20	21	22	23	24	25	26	27	28	29	30	



View of Mount Everest behind the Nuptse face seen from the airstrip at Syangboche.

Oct	ober														2	2017
SUN	MON	TUE	WED	THU	FRI	SAT	SUN	MON	TUE	WED	THU	FRI	SAT	SUN	MON	TUE
1	2	3	4	5	6	7	8	9	10	11	12	13	14	15	16	17
			18	19	20	21	22	23	24	25	26	27	28	29	30	31



Namche Bazar (3880 m) in the 1950s.


Nov	rembe	r													2	2017
WED	THU	FRI	SAT	SUN	MON	TUE	WED	THU	FRI	SAT	SUN	MON	TUE	WED	THU	FRI
1	2	3	4	5	6	7	8	9	10	11	12	13	14	15	16	17
			18	19	20	21	22	23	24	25	26	27	28	29	30	



View from Kala Patthar looking towards Mount Everest and the Khumbu Icefall with Toni Hagen in the foreground, December 1953.

Dec	embe	r													2	2017
FRI	SAT	SUN	MON	TUE	WED	THU	FRI	SAT	SUN	MON	TUE	WED	THU	FRI	SAT	SUN
1	2	3	4	5	6	7	8	9	10	11	12	13	14	15	16	17
			18	19	20	21	22	23	24	25	26	27	28	29	30	31





Toni Hagen (1917-2003)

Calendar © Toni Hagen Foundation Nepal



Toni Hagen Foundation Nepal 540 Lazimpat, Kathmandu-2, Nepal

Phone: +977-1-4440635 Fax: +977-1-4001596 e-mail: thf-n@himalassociation.org

Printed & Distributed by Himalayan Map House (Pvt. Ltd.)

Captions for this calendar were given by botanist and conservationist, Dr Tirtha Bahadur Shrestha, a member of the Toni Hagen Foundation Nepal.

Annapurna II (7937 m), unlike other Himalayan peaks, looks like a 'taut black tent' in the horizon while Toni Hagen is comfortable taking notes of his journey.

Swiss geologist Toni Hagen first came to Nepal in 1950 as part of a technical assistance team sent by the Swiss government. That was an era when foreigners had to seek government permission to travel outside the Kathmandu Valley. As the geologist in the Swiss team, Hagen was allowed to go around the countryside, an experience that whetted his desire to see more of this 'unknown' land. Thus began a relationship with a country that grew into a close friendship over the course of half a century.

Toni Hagen was later taken over by the United Nations making him the original 'UN expert' in the country. He spent nearly a decade travelling more than 14,000 km on foot. His explorations took him all over Nepal and he saw the country like no one else had before him, and very few have since. Hagen's experience of those early days, his geological findings and his views on the society and economy of Nepal have been documented in *Nepal: The Kingdom in the Himalaya* (4th ed, Himal Books, Kathmandu, 1998). Hagen's colour photographs in the book for the first time exposed the social diversity and varied landscape of Nepal. This was a landmark book which introduced Nepal to the world and to Nepalis themselves.

With time, Hagen became deeply involved in the study and practice of development in Asia and elsewhere. But he always kept a keen interest in what was happening in Nepal. He continued to critique Nepal's path to progress and never faltered in his belief that socioeconomic advancement was not possible without genuine democracy achieved through decentralisation. For his contribution to scholarship on Nepal, in 1984, the Royal Nepal Academy awarded him the Birendra Pragyalankar, the highest recognition give by the Nepali state to foreign scholars.

The Toni Hagen Foundation Nepal was set up in 2000 to continue the work begun by Toni Hagen long ago to promote an understanding of the Himalaya and its geography, among Nepalis themselves and in the outside world. This calendar is part of the same attempt and contains pictures taken from the 1950s by Toni Hagen. The slides from the Toni Hagen collection were made available by his family.